Redwood National and State Parks

Redwood National Park Jedediah Smith Redwoods State Park Del Norte Coast Redwoods State Park Prairie Creek Redwoods State Park



sitor Guide

The official 2021 visitor guide of Redwood National and State Parks

Park Map

Discover the best way to navigate Redwood's mosaic of habitats...pages 6-7



Trip Ideas

No matter how short or long your visit is, check out our recommendations...page 6



Big Trees

Learn about the three kinds of redwood trees and the best places to see them...page 5



Camping Find out which of the parks' four developed

campgrounds is best for you...page 10



Scenic Drives

The type of vehicle you drive will determine which roads are suitable for you...page 7



Several designated, pet-friendly adventures should suit the *whole* family...page 3

Pets



Condors Will Soar Overhead

CALIFORNIA CONDORS ONCE ROAMED THE SKIES ALONG THE entire California coast and into the Pacific Northwest. With a nine and a half foot wingspan—the largest of any North American land bird—condors can travel over a hundred miles each day in search of food. These prehistoric-looking scavengers can easily tear into carcasses too large for others, but will gladly consume any carrion they come across. Despite their impressive size, condors are not hunters, and cannot kill prey themselves.

Condors began disappearing as Westward Expansion—beginning in the 1800s—altered their habitat, replacing wide-open spaces with increased disturbance. As new settlers killed bears and mountain lions, it reduced the number of large predators that provided condors with prey to scavenge. The carcasses that homesteaders left behind were often filled with toxic lead fragments from bullets, and poisoning campaigns killed condors



NPS / GAVIN EMMONS



The Superintendents of Redwood National and State Parks welcome you to relax and enjoy one of the most peaceful places on earth. These forests provide sanctuary from the stresses of fast-paced modern life, steadfast and appearing unchanged over eons. But no place is untouched by change and Redwood National and State Parks is no exception.

Recent times witnessed the parks adapt to a global pandemic. Park staff and our partners worked hard to ensure the Redwoods were available as a respite for a weary America during these tough times. Limited in what could be accomplished in-person, our rangers reached out to classrooms through virtual education programs and moved our permit system on-line. While safety is always first and foremost, we modified our visitor center, campground, and office building operations to stay open during the pandemic whenever possible.

Despite these challenges, Redwood National and State Parks will see positive change in 2021. The Grove of Titans will be accessible through a new trail and boardwalk, protecting it for generations to come. Thousands of acres of previously harvested timberlands will be put on a path of recovery through the public/ private efforts of the Redwoods Rising collaborative. Working with our Yurok tribal partners, condors may soon soar over the towering redwoods once again.

We are reaffirming and strengthening our partnership between the three state parks and the national park that make up Redwood National and State Parks. Our visitor services will be even more integrated to better provide information and interpretive services. Our trail crews are developing combined trail maintenance standards to ensure the hiking experience is the same across these four parks. We are excited to see how these efforts will benefit you while also maximizing the efficiency of the work we do throughout the partnership.

who came to clean up the dead "nuisance" wildlife. Within a century, condors had declined to a tiny population in Southern California, and by 1987 they were extinct in the wild.

Condors are poised to come back to their home in the redwoods.

Only 27 condors remained in the world— all living in zoos—when a captive breeding program began. In the span of three decades, it has dramatically increased condor numbers, and they have now been successfully reintroduced to the wild in California's Central Coast, as well as to the Arizona/Utah border and Baja California, Mexico—which are all part of the condors' original range.

Now after years of work by dedicated conservationists, in the next year Redwood National and State Parks will be the release site for another condor reintroduction. This effort has been led by the Yurok Tribe working with numerous partners—including the National Park Service, California State Parks, Oregon Zoo, US Fish and Wildlife Service, US Forest Service, Ventana Wildlife Society, and Pacific Gas and Electric—to prepare for this historic step in condor recovery. Indigenous peoples along the Pacific Coast had lived with condors since time immemorial. For many, like the Yurok, the condor is a fundamental part of their culture and traditions. Yurok wildlife biologists have spent years doing fieldwork to demonstrate the feasibility of reintroducing condors to their homeland. They believe that the return of the condor will also restore spiritual balance to their world.

Redwood National and State Parks is proud to be part of the partnership that will return this critically endangered species to another part of its ancestral territory.

Many people think of national and state parks as places that protect "pristine" nature, but Redwood National and State Parks demonstrates that parks can also repair and restore damaged ecosystems—ranging from thousands of acres of clearcut forest and sediment-laden streams resulting from over a century of logging (see Redwoods Rising, pg 8), to tramped vegetation and exposed roots caused by increased off-trail use by hikers.

Condor reintroduction is another piece of this restoration puzzle whose benefits extend far beyond the parks' boundaries.

Sarah Brimeyer, Park Ranger

While we are not sure what the future holds, we commit ourselves to providing you the best experience in these majestic forests while protecting them in perpetuity.

Brett Silver

RNSP Superintendent (California State Parks)

BED

Steve Mietz RNSP Superintendent (National Park Service)

Steven n. Mitz





National or State Park?

It's both! In May 1994, the National Park Service and California State Parks agreed to cooperatively manage their contiguous redwood parklands. Both park systems have a long history of working together that dates back to Yosemite, which became California's first state park in 1864. Though designated a national park in 1890, Yosemite was briefly managed by both state and federal governments.

Redwood National and State Parks manages 133,000 acres. Our mission is to preserve, protect—and make available to all people, for their inspiration, enjoyment, and education—the forests, scenic coastlines, prairies, and streams and their associated natural and cultural values, which define this World Heritage Site; and to help people forge emotional, intellectual, and recreational ties to these parks.

Mailing Address

Redwood National and State Parks 1111 Second Street Crescent City, Calif. 95531

Web and E-mail www.nps.gov/redw For e-mail, click "Contact Us"

Join the Conversation

facebook.com/RedwoodNPS twitter.com/RedwoodNPS youtube.com/user/RedwoodNPS instagram.com/RedwoodNPS

Park Headquarters ph: 707-464-6101

Newspaper Editors Gregory Litten Candace Tinkler

Visitor Centers: A Great Start

Five visitor and information centers provide orientation, information, and trip-planning advice. Park staff and park partners are on duty.

Crescent City Information Center

Information, live video feed from Castle Rock National Wildlife Refuge, passport stamps, nearby restrooms, Junior Ranger workbook. Location: 1111 Second Street, Crescent City, Calif. Operating Hours: Summer: Open daily, 9 am to 5 pm; Off-season: As staffing permits—please call ahead: 707-464-6101.

Hiouchi Visitor Center

Information, exhibits, park film, passport stamps, restrooms, picnic area, ranger-led activities and programs, Junior Ranger workbook. Location: 9 miles northeast of Crescent City, Calif. on US 199. **Operating Hours:** Summer: Open daily, 9 am to 5 pm; Off-season: Open daily, 9 am to 4 pm.

Jedediah Smith Visitor Center

Information, exhibits, passport stamps, restrooms, picnic area, ranger-led activities and programs (summer only), Junior Ranger workbook. Location: Jedediah Smith Campground (see page 10), 9 miles northeast of Crescent City, Calif. on US 199. Operating Hours: Summer: Open daily, 9 am to 5 pm; Off-season: As staffing permits—please call ahead: 707-464-6101.

Prairie Creek Visitor Center

Information, exhibits, passport stamps, restrooms, picnic area, ranger-led activities and programs (summer only), Junior Ranger workbook. ADA trails. Location: 6 miles north of Orick, Calif. on the Newton B. Drury Scenic

Parkway (exit off US 101).

Operating Hours: *Summer:* Open daily, 9 am to 5 pm; *Off-season:* Open daily, 9 am to 4pm.

Thomas H. Kuchel Visitor Center

Information, exhibits, park film, passport stamps, restrooms, picnic area, ranger-led activities and programs (summer only), Junior Ranger workbook. Location: 2 miles south of Orick, Calif. on US 101. Operating Hours: Summer: Open daily, 9 am to 5 pm; Off-season: Open daily, 9 am to 4 pm



If you're an America the Beautiful pass holder ("Annual," "Military," "Senior," "Access," or "Volunteer"), you enjoy free entry to more than 2,000 federal recreation sites, including national parks. Now, those same benefits are extended to state parklands within Redwood National and State Parks: With your America the Beautiful Pass, you won't pay day-use fees (where applicable) at Jedediah Smith Redwood, Del Norte Coast Redwood, and Prairie Creek Redwood State Park. "Senior" and "Access" passholders receive a 50% discount on camping fees, too! Of course, visitors with a California State Parks Annual or Special Pass will continue to receive the same benefits and discounts they've enjoyed at sites throughout the state.

Find out which pass is right for you and where passes can be purchased by visiting any park visitor center (see left) or online at:

California State Parks Annual or Special Passes www.parks.ca.gov

America the Beautiful Pass Series www.nps.gov/findapark/passes

Passport Stamps

Don't forget your park passport stamp! Stamps are available at all visitor centers in Redwood National and State Parks. Each of the five visitor centers has a unique stamp. Redwood National Park can be found in the Western Region (page 83) of the passport booklet.

ATH GRAD







Martin and

20450306562075

The Fine Print: What You Need to Know

.....

Dates and Hours of Operation

Redwood National and State Parks is open every day. Visitor centers (above), campgrounds (see page 10), and day-use areas maintain regular/seasonal hours of operation.

Sportfishing

Sportfishing requires a California fishing license for those 16 years-old and older and must be in accordance with California Department of Fish and

Fees and Reservations

State parks collect day-use fees at entrance stations and fees are required for camping at campgrounds; camping reservations may be required (see pages 10-11). Holders of qualifying park passes may be eligible for discounts (see above).

Special Use Permits

Permits are required for scientific research, collecting, organized events, and commercial activities. Call 707-465-7307 or visit www.nps.gov/redw for more information.

Crescent City, California Weather							
Month	Average High	Average Low	Average Precip.				
January	54.1°F (12.3°C)	39.5°F (4.2°C)	11.6" (29.5 cm)				
February	55.7°F (13.2°C)	40.5°F (4.7°C)	9.9" (25.2 cm)				
March	56.9°F (13.8°C)	40.9°F (4.9°C)	9.0" (22.7 cm)				

Wildlife (CDFW) regulations. For more information, contact the CDFW Field Office at (707) 445-6493.

Firearms and Hunting

Federal law allows people who can legally possess firearms under applicable federal, state, and local laws to possess firearms in National Park Service (NPS)-administered lands within Redwood National and State Parks. It is the responsibility of visitors to understand and comply with all applicable state, local, and federal firearms laws. Federal law also prohibits firearms in federal buildings in the national park; those places will be marked with signs at all public entrances.

State laws prohibit firearms in California State Parks-administered lands.

Hunting (and/or any discharge of firearms) is prohibited in Redwood National and State Parks.

Drone Aircraft

Federal and state laws prohibit the use of drones anywhere in Redwood National and State Parks.

Backcountry Camping

Permits are required for camping at all our backcountry campsites. These are now issued online. Visit www.nps.gov/redw to apply, or call 707-464-6101 for more information.

Tall Trees Access Road

The gated Tall Trees Access Road is only accessible via a free permit. Fifty permits per day are issued online. Visit www.nps.gov/redw to apply, or call 707-464-6101 for more information.

Collecting and Vandalism

Disturbing, defacing, or collecting any park resource without a permit is prohibited. Exceptions on national (NPS) parklands *only*: apples (five per person per day); acorns (ten gallons per person per day); and berries, hazelnuts and unoccupied seashells (one gallon per person per day). Exception on state (CDPR) parklands *only*: berries (five pounds per person per day).


April	59.1°F (15.1°C)	42.4°F (5.8°C)	5.3" (13.6 cm)
May	61.9°F (16.6°C)	45.3°F (7.4°C)	3.5" (8.8 cm)
June	64.9°F (18.3°C)	48.3°F (9.1°C)	1.6" (4.0 cm)
July	66.9°F (19.4°C)	50.6°F (10.3°C)	0.5" (1.1 cm)
August	67.3°F (19.6°C)	50.9°F (10.5°C)	0.6" (1.6 cm)
September	67.6°F (19.8°C)	49.1°F (9.5°C)	1.8" (4.7 cm)
October	64.1°F (17.8°C)	46.2°F (7.9°C)	5.2" (13.3 cm)
November	58.4°F (14.7°C)	42.9°F (6.1°C)	9.9" (25.0 cm)
December	54.7°F (12.6°C)	40.1°F (4.5°C)	11.7" (29.6 cm)

Safety

The wild animals, plants, waterways, and other natural features, as well as certain weather conditions that occur here, can be dangerous. For more information about protecting yourself and your parks, see page 12. *In case of emergency dial: In case of emergency dial:*

Ranger-Led Programs & Activities

MAKE NEW MEMORIES AND LEARN! Park staff lead a variety of seasonally available activities and educational programs throughout the parks that are free, informative, and fun for all ages.



Programs are available mid-May to mid-September. Some winter walks are offered too. Inquire at visitor centers *(left) or campground bulletin boards for* times, topics, and locations.



TIDEPOOL WALK (2 HOURS, AS TIDES PERMIT) Get your hands (and feet!) wet while discovering delicate tidepool creatures. A park ranger-naturalist leads this investigation into the hidden world beneath the waves. Shedules will be at visitor centers and on our website. Come prepared: dress for the weather; wear sturdy hiking shoes or boots (no sandals) with non-slip soles!



CAMPFIRE PROGRAMS (1 HOUR) As darkness descends on the North Coast, the Jedediah Smith, Mill Creek, and Elk Prairie campgrounds (see page 10) are ideal settings for a creative and inspiring evening. Programs may include narrated slide shows, storytelling, music, and/or games. Campfire circles and outdoor amphitheaters are wheelchair accessible.



NATURE WALKS (1-2 HOURS) Immerse yourself in the forest, sea, or prairielands. Join a park ranger for a down-to-earth exploration of the natural communities that contribute to one of the most diverse ecosystems on Earth. Come prepared: dress for the weather; bring drinking water and a snack; wear sturdy hiking shoes or boots with non-slip soles.

FAQs: Where can I...



...find an accessible trail in the redwoods?

Jedediah Smith Redwoods State Park: Leiffer Loop Trail and Simpson-Reed Grove (see page 6). Prairie Creek Redwoods State Park: Several trails and loops begin at the Prairie Creek Visitor Center. Off the Newton B. Drury Scenic Parkway is an accessible path at "Big Tree Wayside" (see page 7).



...take my pet for a walk in the redwoods?

Jedediah Smith Rewoods State Park: Walker Road (see page 6). Prairie Creek Redwoods State Park: Cal Barrel Road (see page 7). Pets on a leash not exceeding six feet in length are allowed at designated campgrounds, picnic areas, public roads, parking areas, and beaches with road access.



...have a campfire?

Fires are only permitted in park-provided grills and fire rings at picnic areas, campgrounds, and designated backcountry camps; on Redwood Creek gravel bars per conditions of a valid permit; and, on national parkland beach wave slopes. Up to 50 pounds of dead and downed wood (including driftwood) may be collected from: Freshwater, Hidden, Crescent, and Enderts beaches; Redwood Creek gravel bars; and, within ¼-mile radius of designated backcountry camps on national parkland. Wood collection is prohibited in developed campgrounds. On state parklands, up to 50 pounds of driftwood only may be collected by hand, per person, per day.

...ride my bicycle?

Bicycles are permitted on all public roadways open to vehicle traffic, as well as on designated backcountry bicycle routes (see page 11). Biker/hiker campsites are available at all developed campgrounds and at some backcountry campsites.

...ride my horse or travel with pack animals?

Travel with horses and/or pack animals is allowed only in designated areas or on designated routes and trails (see page 11). Camping with horses is allowed at two stock-ready campsites along these routes; free permit may be required.

...take my motorhome, RV, or trailer?

With the exception of major highways, Newton B. Drury Scenic Parkway, and access roads to visitor centers and campgrounds (though length limits may apply—see page 10), motorhomes, recreational vehicles (RVs), and trailers are ill-advised or prohibited on other roadways. Check-out the map on pages 6-7

Area Information Chambers of Commerce & Visitor Bureaus

Arcata, Calif.

California Welcome Center 1635 Heindon Road Arcata, CA 95521 ph: 707-822-3619 www.arcatachamber.com

Blue Lake, Calif.

P.O Box 476 Blue Lake, CA 95525 ph: 707-688-5655 www.sunnybluelake.com

Brookings, Ore.

16330 Lower Harbor Road Brookings, OR 97415 ph: 541-469-3181 or 800-535-9469 www.brookingsharborchamber.com

Crescent City, Calif. / Del Norte County

1001 Front Street Crescent City, CA 95531 ph: 707-464-3174 or 800-343-8300 www.exploredelnorte.com

Eureka, Calif. **Eureka Visitors Center** 240 E Street

Eureka, CA 95501 ph: 707-798-6411 www.visiteureka.com

Humboldt County Visitors Bureau 322 1st Street Eureka, CA 95501 ph: 800-346-3482 www.visitredwoods.com

Klamath, Calif.

P.O. Box 476 Klamath, CA 95548 ph: 707-482-7165 or 800-200-2335 www.klamathchamber.com

McKinleyville, Calif.

P.O. Box 2144 McKinleyville, CA 95519 ph: 707-839-2449 www.mckinleyvillechamber.com

Orick, Calif.

P.O. Box 234 Orick, CA 95555 ph: 707-488-2885 www.orick.net





...have a picnic?

Picnic tables are available at numerous locations throughout the parks, including all visitor centers (see page 2). Help Keep Wildlife Wild: never feed wildlife; properly store and dispose of all food and garbage-even crumbs.



...find lodging?

While there are no lodging services (hotels, motels, or hostels, etc.) within the parks, lodging is available in and around nearby communities—contact local chambers of commerce. See "Area Information," (above-right) for more information.

...dine or purchase groceries?

While there are no food services within the parks, food is available in and around nearby communities—contact local chambers of commerce for more info. See "Area Information," (above-right). Full-service grocery stores are available in Brookings, Ore., and Crescent City, Trinidad, McKinleyville, Arcata, and Eureka, Calif.

...go camping?

Camping is permitted: in four developed campgrounds; at numerous designated backcountry camps; and at dispersed sites on Redwood Creek gravel bars upstream of MacArthur Creek and no closer than 1/4-mile from Tall Trees Grove. Permits, reservations, and/or fees may apply (see pages 10-11). Outside the national and state parks, tent, trailer, and RV camping may be available on adjacent public lands or nearby private campgrounds. See "Area Information" for additional information.

4.7% preserved in public lands ≤ 1% privately owned & managed

...see some really tall trees?

When logging began in 1850, roughly two million acres of ancient or "old-growth" coast redwood forest canopy mantled the coastal mountains of California. Today, just about five percent remains. Redwood National and State Parks preserves over 35 percent of all remaining, protected oldgrowth coast redwood forests in California.

To experience these rare yet iconic forests yourself, refer to the map on pages 6-7: Shaded areas identify the general locations of old-growth forests. Most "Recommended Short Walks" and "Recommended Scenic Drives" offer easy access to some really tall trees. Most of the "Suggested Hikes" in the chart on page 11 also traverse old-growth forests.

Even travelers on major highways will catch a glimpse of these giants (just keep an eye on the road!): look for ancient coast redwoods along US 199 through Jedediah Smith Redwoods State Park, as well as on US 101, especially just south of Crescent City, Calif. in Del Norte Coast Redwoods State Park—it's not called the Redwood Highway for nothing!

Coastal Wonders

Seastacks, tide pools and cold, crashing waves are common along our 40-miles of protected coastline.

Marine Protected Areas

IMAGINE AN ALIEN WORLD, WHERE ROCKS ARE PAINTED WITH living rainbows and crawling with colorful critters. Special skills allow for creatures to disappear within plain sight. Animals digest their food outside of their bodies beneath a towering watery forest. There are neighborhoods permanently drenched in darkness beneath a speckled bioluminescent sky. This bizarre world exists just a stone's throw from Redwood National and State Parks iconic redwood groves.

These habitats are home to remarkable ecosystems and wild creatures.

Each year, over one million visitors travel from around the world to visit Redwood National and State Parks. Many seek to step back in time when visiting the ancient old growth redwoods. Others come to enjoy long walks on pristine beaches. Some wander along restored creek beds, observing salmon accomplish the unimaginable. Of the millions that visit each year, few are aware of a nearby mystery: a colorful world hidden within an underwater wilderness.

Just beyond park boundaries, fifteen Marine Protected Areas (MPAs) lie off the coasts of Humboldt and Del Norte counties. These MPAs are home to remarkable ecosystems and wild creatures that are rarely noticed by visitors.

Just as our nation's parks protect special places on land, California's statewide network of MPAs protect marine animals and their underwater homes. Within these protected areas, fishing and other human impacts are limited, providing a refuge for diverse marine life to live and reproduce. Within Northern California's MPAs you will discover tranquil estuaries, lush bull-kelp forests, colorful rocky reefs, productive sandy bottom habitats, and deep ocean canyons. California's 124 MPAs connect these habitats, protecting marine life during many stages of their life.

Like underwater parks, MPAs mirror the marvels you have come to explore on land, while providing a vital resource protection to our coastal ocean. Just like ancient redwood groves, these submerged treasures provide a playground for the visitor's imagination.

33% of California MPAs are located next to California State Parks, a preservation partnership which benefits both land and sea. Visitors to Redwood National and State Parks can experience MPAs in many ways.

Seasonal interpretive programs focused on the watery world are offered during the summer months, shedding light on some of the ocean's myths and mysteries. MPAs are open for everyone to explore, providing opportunities for ocean recreation including surfing, diving, kayaking and wildlife viewing.

Although the ocean contains incredible beauty worth exploring, California's north coast waters are turbulent and frigid. Always use caution when recreating in or near the water.



The colorful underwater world is closer than you think, hosting incredible life. During your visit to walk amongst ancient giants, let your mind wander to what vibrant mysteries are just offshore. Visit an MPA today!

Angela Edmunds, Marine Protected Area Interpreter



A life vest can be the difference between an incident and a tragedy. Enjoy the beaches but don't let the ocean catch you off guard:

Sneaker Waves are very large waves that can occur at any time. Never turn your back on the ocean.

Rip Currents are strong out-going currents that can occur at any time. They are stronger than you are.

Rising Tides can cut off access. Know the tides; plan for rising water.

Think "TSUNAMI!" if you feel a strong earthquake. Go to high ground or inland. Stay there.

Cold Water quickly paralyzes muscles, making it hard to swim.

If someone in the water appears to be in trouble, *CALL 911*. Don't go in after them—you may not survive.



You are in Tsunami and Earthquake Country

Since 1933, Crescent City, California has recorded 34 tsunamis—more than any other community on the Pacific Coast of the United States. Crescent City's tsunami preparedness came at the highest of costs, however. Often through unwelcomed experience and practice, it has proven itself to be one of the most tsunami ready cities on the Pacific Coast. *These tips will help you to stay safe while visiting tsunami country:* What to do during a Tsunami Advisory:
Because of the threat of a potential tsunami and the danger to those in or near the water, local officials may close beaches and evacuate harbors and marinas. *Please obey their directions.*

Protect yourself during the earthquake

Know the signs of a tsunami:

- A strong earthquake lasting 20 seconds or more near the coast.
- A noticeable rapid rise or fall in coastal waters.
- A loud roaring noise from the ocean.

If you are in a coastal area and feel a strong earthquake ...:

- Drop, cover, and hold on.
- Protect yourself from the earthquake.
- When the shaking stops, move quickly to higher ground away from the coast. A tsunami may be coming within minutes.
- Be prepared for aftershocks which happen frequently after earthquakes. Each time the earth shakes: drop, cover, and hold on.
- Move as far inland and uphill as possible.

What to do during a Tsunami Watch:

- Use a NOAA Weather Radio or listen to local radio or television stations for updated information.
- Locate loved-ones and review evacuation plans.
- Be ready to move quickly if a Tsunami Warning is issued.

What to do during a Tsunami Warning:

- If you hear a tsunami warning siren, detect signs of a tsunami, or hear about a tsunami warning on the radio or TV, move to higher ground and inland immediately.
- Bring pets with you to keep them safe.
- Take your disaster supplies kit. Having adequate supplies on hand will make you more comfortable.
- Watching a tsunami from near the shore is dangerous, and it is against the law to remain in an evacuated area.
- Keep listening to NOAA Weather Radio or local radio or TV for the latest updates.

What to do after a tsunami:

- Return *ONLY* when local officials tell you it is safe to do so. A tsunami is a series of waves that may continue for hours. Do not assume that the danger is over after one wave. The next wave(s) may be larger than the first.
- Stay away from damaged areas so emergency responders can have full access.
- Stay out of any building that has water around it and take care when re-entering any structure. Surge floodwater may damage buildings.



Move to high ground or inland as soon as you can





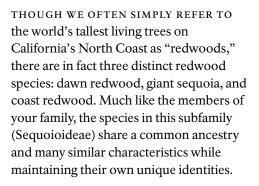
4 Redwood Visitor Guide



©DEAN PENNALA / SHUTTERSTOCK.COI

Ancient coast redwoods seen along the Newton B. Drury Scenic Parkway in Prairie Creek Redwoods State Park (see "Recommended Short Drives" on pages 6-7).

Three Redwoods: All in the Subfamily



Fossil evidence suggests that redwoods descended from a group of conifers that thrived across Europe, Asia, and North America when dinosaurs roamed the Earth—in the Jurassic period more than 145 million years ago. As Earth's climate gradually and generally became cooler and drier, redwoods became restricted to three distinct geographic regions and evolved into the three species we know today.

All redwoods are cone-bearing trees and get their common name from their reddish-brown bark and heartwood. And, by whatever name, these magnificent trees have the uncanny ability to inspire awe and mystery. It's a subfamily tradition!

DAWN REDWOOD Metasequoia glyptostroboides

Thought to have been extinct for millions of years, the dawn redwood was rediscovered in 1944 by a forester in the Sichuan-Hubei region of China. Also popular as an ornamental today, the tree is easily distinguished from its California relatives by its smaller size and deciduous leaves.

Distribution: Central China. Height: To 140 feet (43 m). Diameter: To 6 feet (2 m). Age: Indeterminate. Leaves: Deciduous; needle-like with small stalk, arranged opposite each other. Cone size: Like a large olive; shed yearly. Seed size: Like a tomato seed. Reproduction: By seed only. Habitat/climate: Indeterminate.



GIANT SEQUOIA Sequoiadendron giganteum

Quick-growing and long-lived (some over 3,000 years), no tree is more massive than the giant sequoia. The General Sherman Tree in Sequoia National Park is the most massive living thing on Earth, with an estimated total volume of over 50,000 cubic feet.

Distribution: Western slopes of Sierra Nevada Mountains in Central California. Height: To 314 feet (96 m). Diameter (DBH): To 30 feet (9 m). Age: To more than 3,000 years. Leaves: Evergreen; awl-shaped, attached at base. Cone size: Like a chicken egg; can stay on tree for two decades. Seed size: Like an oat flake. Reproduction: By seed only. Habitat/climate: Seedlings require abundant light, are frost tolerant, and drought-

resistant.

COAST REDWOOD Sequoia sempervirens

Coast redwoods are the tallest trees in the world. Dense forest stands grow on nutrient-rich river bars and flood plains, protected from the wind. Heavy winter rains and fog from the Pacific Ocean keeps the trees continually damp, even during summer droughts.

Humble beginnings: Actual size of a coast

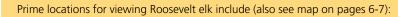
redwood seed cone. NPS COLLECTION

Distribution: Northern California coast, and into southernmost coastal Oregon. Height: To 379 feet (115 m). Diameter (DBH): To 26 feet (8 m). Age: To more than 2,000 years. Leaves: Evergreen; both needle- and awlshaped, attached at base. Cone size: Like a large olive; shed after 1-2 years. Seed Size: Like a tomato seed. Reproduction: By seed or sprout. Habitat/climate: Seedlings are shadetolerant but frost sensitive; require abundant moisture.

Watchable Wildlife: Roosevelt Elk

.....

Roosevelt elk (*Cervus elaphus roosevelti*) is the largest subspecies of North American elk and one of the most commonly seen mammals in Redwood National and State Parks. Though abundant today, as few as 15 Roosevelt elk remained in California in 1925 when one of the last herds made its stand in Prairie Creek Redwoods State Park. Since then, protection of critical habitat in parks and surrounding areas has allowed the population to rebound.



Marbled Murrelet: On the Edge of Extinction



- Elk Prairie: Six miles north of Orick, Calif. or 34 miles south of Crescent City, Calif. on the Newton B. Drury Scenic Parkway.
- Elk Meadow: Exit Davison Road three miles north of Orick, Calif. or 39 miles south of Crescent City, Calif. on US 101.
- Gold Bluffs Beach (day-use fee area): From Elk Meadow (see above), continue four unpaved miles on Davison Road (trailers prohibited; motorhomes/RVs not advised).
- Bald Hills Road: Exit Bald Hills Road one mile north of Orick, Calif. or 41 miles south of Crescent City, Calif. on US 101; continue about nine miles or more on Bald Hills Road to upland prairie and oak woodland habitat.



Elk may appear almost anywhere—even along major roads and the busy US 101 corridor. Biologists think that road kills are among the major cause of death for elk in the parks. For your safety and theirs, please respect posted speed limits and always watch for wildlife.

Adult males (bulls) weigh up to 1,200 pounds and will aggressively guard their harems, especially during the fall mating season. Female cows may be very protective during calving season, typically May– June. *Never approach wild elk!* Observe them from a distance with binoculars or photograph them with a telephoto lens. SHELTERED IN A SOFT NEST OF MOSS AND FERNS, A MARBLED MURRELET CHICK waits silently atop a massive coast redwood branch high above the forest floor. It's parents spend their day at sea diving for small fish, returning at dusk to feed their solitary offspring. Like the fog that shrouds the North Coast, the life of the marbled murrelet (Brachyramphus marmoratus) is connected to both forest and sea.

Nearby, a Steller's jay hops along the forest floor scavenging for any morsel of food. Aggressive and incredibly intelligent—they can remember hundreds of different food locations—jays and their fellow corvids (ravens and crows) flourish at the ecologicallyrich edges of the redwood forest.

The edges of this once unbroken forest have increased a hundred-fold in as many years. Logging, highways, cities, campgrounds, and picnic areas open broad boulevards into the heart of the coast redwood forest. Thus exposed, murrelet chicks and eggs make easy meals for crafty corvids. As the forest edge continues to expand, the marbled murrelet lives on the edge of extinction.

Never Feed Wildlife! It's dangerous to you, the fed animal, and other wildlife. It's against the law, too! Store food and smelly items in bear-proof storage lockers. Keep food within arm's reach when cooking or preparing. Together, we can ensure a place in the wild for a rare bird.

Jeff Denny, Park Ranger





Irip Ideas

6 Redwood Visitor Guide

Recommended Short Walks

6 - 9 and 10 - 16 on map refer to Mid-Level Walks and Longer Day Hikes, respectively (see page 11 for more).

Stout Grove Trail **1**

Distance & Duration: ~1/2 mile; 30 minutes. Easy; Level trail surface

Location: Signed access road to trailhead located on east end of summer, a bridge over the Smith River provides easy access from Howland Hill Road (see "Highlighted Scenic Drives," below). In Jedediah Smith Campground.

thriving in the rich soils of the Smith River floodplain. Flood waters groves, revealing the full stature of the 300-foot coast redwoods Description: This loop trail meanders among colossal redwoods inhibit the growth of understory trees and plants seen in other on display.

Lady Bird Johnson Grove Trail **2**

Distance & Duration: ~11/2 miles; 45-60 minutes. Easy-moderate; Level trail surface with grades.

trailhead corresponds to marked interpretive stops along the trail. Lady Bird Johnson dedicated Redwood National Park in 1968. In spring, rhododendrons and azaleas abound, while vine and big-Description: This historic walk winds through upland stands of onto Bald Hills Road and continue 21/2 miles to signed trailhead old-growth redwood, Douglas fir, and tanoak to the site where leaf maple reveal their bold colors in the fall. A brochure at the Location: ~1 mile north of Orick, Calif. on US 101, turn east

Circle Trail 3

Easy; Level trail surface

Distance & Duration: ~1/2 mile; 30 minutes

mile north of Elk Prairie on the Newton B. Druny Scenic Parkway **Location**: Trail begins at the well-marked Big Tree wayside, ~ 34 (see "Recommended Scenic Drives," below).

Description: With access to Big Tree—one of the largest in Prairie Creek Redwoods State Park—this trail offers time-pressed visitors an opportunity to experience a lush old-growth redwood forest.

Revelation Trail

Easy; Level trail surface.

1 mile north of US 101 on the Newton B. Druny Scenic Parkway Location: Trailhead located at the Prairie Creek Visitor Center, Distance & Duration: ~0.3 mile; 15 minutes. (see "Recommended Scenic Drives," below).

senses: touch, hear, smell, and taste your way to a more complete Description: Developed specifically for the visually impaired but enjoyable for all, this trail encourages you to engage all your understanding of the redwood ecosystem.

Highlighted Scenic Drives

Howland Hill Road

Mostly unpaved, mostly two-way traffic; Motorhomes/RVs and Distance & Duration: 10 miles. 45 minutes. trailers not advised.

New Paved, Direc

Description: This not-to-be-missed alternative to US 101 passes Calif. or 4 miles south of Klamath, Calif. Orick,

trailheads, ADA trails, Big Tree Wayside, Prairie Creek Visitor Center Redwoods State Park. Northbound traffic take EXIT 753 through the heart of the old-growth redwood forest in Prairie Southbound traffic take EXIT 765. Features include numerous and Elk Prairie Campground.

Creek

Coastal Drive Loop

Mostly paved, one-way northbound traffic only between Alder Camp estuary. Whales, sea lions, and pelicans may be seen from overlooks Overlook, and don't miss the World War II radar station-disguised (restricted to one-way, northbound traffic, only) toward the mouth iption: This narrow road with steep grades and sharp curves and Klamath Beach roads; Motorhomes/RVs and trailers prohibited. Turn right (north) and continue ~1% miles on unpaved road turn left onto Alder Camp Rd. and proceed 2 miles to junc the Klamath River) and exit Klamath Beach Road; after $1\gamma_2$ Directions: From Klamath, Calif.: drive south 1 mile on US 101 panoramic views of the Pacific Ocean and Klamath River Klamath River. Turn right (east) onto the paved Klamath high above the crashing surf. Enjoy a picnic at the High Bluff camping can be accessed from the Coastal Trail - Flint Ridge as a humble farmhouse and barn. Hiking and backcountry Distance & Duration: ~9 miles, round-trip; 45 minutes. Road and travel ~4 miles to return to US 101 miles, of the Beach Descr offers over. tion.

Jing, narrow roads and wet or foggy conditions can be rdous—please obey posted speed limits and road signs. In the lookout for large logging trucks, especially on Bald Road. Motorhomes/RVs and vehicles pulling trailers Id obey size/length restrictions. he Road Windii Windii hazarc Be on Hills R

ere Is Avenue of the Giants?

NPS COLLECTION

or boating among thousands of acres of coast redwoods scenic drive that parallels US 101 and the South Fork of the Eel About 80 miles south of Orick, Calif. (120 miles south of Crescent City), Avenue of the Giants (State Route 254) is a 32-mile camping, hiking, biking, horseback riding, swimming, Numerous public and privately operated services are available in the communities along the route: enjoy auto touring, pic-River through the heart of Humboldt Redwoods State Park. nicking, fishing,

Bald Hills Road

HARRY A. MERLO STATE RECREATION AREA

A A S Big Lagoon Beach and County Park

Unpaved road

Redwood National and State Parks boundary

PATRICK'S POINT

Scenic Drive

California State Park

boundary

Trail

İ.

Old-growth coast

redwoods

0

U

C – F

4

٩

FOR YOUR SAFETY

Check the tide tables before walking on the beaches. Rising water can trap you against a cliff with no possibility of escape. High Tide Check the tid

Tsunami Hazard Zone If you feel an earthquake, think "tsunami!" Go to high ground or inland and stay there.

Heavy Surf Very large, powerful "sneaker" waves can occur at any time. They will quickly pull you into the water and survival is unlikely. Never turn your back on the ocean.

Falling Limbs Tree limbs can fall during high winds, especially in old-growth forests.

ing on them or ar the edge invites a. Because of falling ing below cliffs is are likely to crumble and Climbing on them or dangerous. Keep away Steep Cliffs Cliffs are likely ing near



101 and turn left (east-northeast) onto Elk Valley Road; continue 1 mile and turn right (east) onto Howland Hill Road; after ~1% miles the road becomes unpaved as it enters Jedediah Smith Redwoods State Park; continue another 5 ${\cal V}_2$ miles on Howland Hill Road until it becomes Douglas Park Road (paved); after ~11/2 miles turn left Directions: From Crescent City, Calif .: drive south 1 mile on US onto South Fork Road; after 1/2 mile South Fork Road junctions with US 199 just east of Hiouchi, Calif. or enter from Hiouchi, Calif. and follow signs to "Stout Grove."

Description: Just a couple miles east of Crescent City, an unpaved stretch of Howland Hill Road offers motorists an intimate encoun-Redwoods State Park. Numerous pull-outs and trailheads along ter with the towering old-growth redwoods in Jedediah Smith the way, including the Boy Scout Tree Trail and Stout Grove.

Bald Hills Road

Mostly paved, two-way traffic; Motorhomes/RVs and trailers not advised.

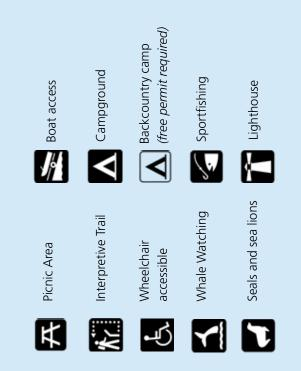
Distance & Duration: ~17 miles, (from junction with U.S. 101 to Lyons Ranch trailhead); 45 minutes.

Redwood Creek Overlook provides outstanding views of its namesake groves) before passing through several open prairies resplendent with ranch sites. Near this southernmost part of Redwood National Park is spring wildflowers, Roosevelt elk, and black bear. Along the way, the trailheads leading to the picturesque and historic Dolason and Lyons Description: Ascend a steep, 15 percent grade through old-growth drainage as well as the Pacific Ocean in the distance. Further on are Orick, Calif. on US 101; after ~13 miles road becomes unpaved. redwoods (with trail access to the Lady Bird Johnson and Tall Trees Directions: Signed exit for Bald Hills Road is ~1 mile north of Schoolhouse Peak—the highest point in the parks at 3,097 feet.

Whe Where Are The Drive-Through Trees?

There are no drive-through redwood trees in the parks—though you are within a few hours drive of all of them.

skyward to the tops of these living giants, we hope their scale and through trees. They are along US 101 in Klamath, Myers Flat, and Leggett, Calif. Whether we drive through, walk beside, or peer Today, there are only three remaining coast redwood drivetimelessness captures imagination and inspires your care.



rinidad

TRINIDAD STATE BEACH

5 Miles

5 Kilometers

olo





The drive to protect the redwoods on the northern coast of California began in 1917 after the completion of Highway 101. A group of prominent scientific scholars traveled to Humboldt and Del Norte counties to bear witness to the magnificent redwood groves found there. After seeing widespread destruction of the forests along the new highway, they were astounded that not one tree was protected for public enjoyment. They founded Save the Redwoods League in 1918 with the intention of changing that.

Since 1918, Save the Redwoods League has protected and restored redwood forests and connected people with their peace and beauty. In our second century, our overarching goals are to protect the remaining old-growth redwood forests, restore young forests at a landscape scale so that they become the old growth of the future, and create world-class park experiences to inspire new audiences that reflect the diversity of California's population. Save the Redwoods League has assisted in preserving more than 217,000 acres of redwoods, including areas within Redwood National and State Parks.

For more information, contact the League:

Save the Redwoods League 111 Sutter Street, 11th Floor San Francisco, CA 94104

SaveTheRedwoods.org

ph: 888-836-0005 membership@SaveTheRedwoods.org. Many different organizations, people, and projects are a part of the parks' past-and future.

Rebuilding Redwood Ecosystems

AT REDWOOD NATIONAL AND STATE PARKS (RNSP) YOU will be amazed by 40,000 acres of ancient redwoods—these towering giants are 45% of the world's last old-growth redwoods. But not all the forests are the same here. Twothirds (80,000 acres) of RNSP are second-growth forests these are young, crowded forests that grew back after oldgrowth redwoods were clear-cut in the 20th century. Before RNSP was created, industrial logging damaged ecosystems, destroyed streams, carved hundreds of miles of logging roads, and fragmented redwood habitats. Negative effects from that logging continues to be felt today.

A landscape-scale restoration program called "Redwoods Rising" has begun. The goal is to fast-track the development of healthy redwood ecosystems in park lands that were logged. We are re-occupying old logging roads, restoring rivers, and repairing second-growth forests. An ecosystem benefit of this will be to join fragmented habitats across state and federal boundaries. Additionally, restoration should build natural resiliency in RNSP to the impacts of drought, fire, diseases, invasive species, and climate change.

This year, you will see and hear crews doing restoration work near Prairie Creek and Mill Creek.

Formed in 2018, Redwoods Rising is currently a collaboration among Save the Redwoods League, the National Park Service, and California State Parks. This partnership combines our different resources. Together we will reconnect 40,000 acres of old-growth redwoods. Together, we can work at a scale needed to restore tens of thousands of acres of damaged habitats.

During 2021, you will be driving along U.S 101 and might see restoration crews working. Redwoods Rising involves restoration thinning in second-growth forests. These young forests now hold unnaturally dense amounts of different trees—often more than a thousand thin trees in each acre. To reduce the unhealthy tree density, many young Douglasfirs and some young redwoods will be removed.



The remaining young redwoods will then grow vigorously with the light and space to eventually become giants.

Since the Redwood Expansion Act of 1978, RNSP has been finding ways to restore our rivers and logged forests. Decades of testing and experimentation has proven that degraded second-growth forests can be restored—but a careful human-hand is needed. We have successfully removed hundreds of miles of logging roads, fixed miles of river ecosystems, and thinned several thousand acres of second-growth forests. You can easily experience a previously restored area if you walk the Ah-Pah Interpretive Trail on the Newton B. Drury Scenic Parkway.

But, we have so much more to restore—and this is why we need Redwoods Rising. The first phase began in October 2019 at the Prairie Creek and Mill Creek Watersheds. Redwoods Rising will initially restore 10,000 acres of second-growth forest. Rivers will be restored and we will re-occupy or remove some old logging roads.

Redwoods Rising has already brought jobs into the local area and increasing economic benefits will be felt near and far. Eventually, park visitors could have more hiking and biking opportunities when legacy logging roads are turned into trails.


This project will benefit future generations of visitors. Just imagine: in a couple of human lifetimes from now, there will be additional tens of thousands of acres of old-growth redwoods to be enjoyed by all. I hope you are amazed by that too!

Gregory Litten, Park Ranger

Who's Newton B. Drury?

Perhaps you've driven the scenic parkway named in his honor in Prairie Creek Redwoods State Park (see page 7), or seen his name above the entryway to the Crescent City Information Center. But who was he?

Considered by many "the man who saved the redwoods," Drury dedicated 40 years of his life to preserving these forests and



Newton B. Drury

was instrumental in securing hundreds of thousands of acres as parklands. A fitting symbol of the continuing partnership between the National Park Service, California State Parks, and the Save the Redwoods League, Drury served as director of all three organizations during his career.

Drury noted, "There are values in our landscape that ought to be sustained against destruction though their worth cannot be expressed in money terms. They are essential to our life, liberty and puruit of happiness; this nation of ours is not so rich it can afford to lose them; it is still rich enough to afford to preserve them."

Our Partner: Redwood Parks Conservancy

You may have discovered that providing visitor services in these parks is a collaborative effort between the National Park Service, California State Parks, and the non-profit Redwood Parks Conservancy (RPC). RPC is the official non-profit partner of Redwood National and State Parks, as well as other public lands in our region. All these partners work hard to ensure that your public lands are well-managed so you can safely enjoy and learn about these forests, beaches, prairies, and wildlife.


Redwood Parks Conservancy is here to support and supplement park operations. RPC staff help orient park visitors and provide educational products at stores in all five Redwood National and State Parks' visitor centers. By making sales, fundraising, obtaining grants, acquiring donations, and coordinating family events, RPC raises funds to funnel back to the parks for important needs.

If you want to help support redwood parks on the far north coast of California, consider joining fellow redwood enthusiasts by becoming a RPC member. You'll receive a number of benefits, including sales discounts, a subscription to our quarterly mail newsletter, email announcements, updates, and fun event invitations.



Redwood Parks Conservancy staff at Prairie Creek Visitor Center.

Stop by and say hello to one of our blue-shirted staff; while you're here, become a member and receive a free gift! We look forward to helping you create lasting memories as you explore your parks. **www.redwoodparksconservancy.org**



Pick-up a copy of the Redood Junior Ranger booklet at any Redwood National and State Parks visitor center (see page 2 for locations).

Keep It Crumb Clean Help Keep Wildlife Safe and Healthy

LEEP / >

Did you know that human food and garbage can hurt wildlife? Keeping our parks clean and safe is important! Decode the secret message to find out what you can do to help wildlife in Redwood National and State Parks. Some of the pictures make the sound of the word. You may also have to subtract (-) or add (+) letters to the word.



Be a Junior Ranger!

Want to learn even more about your parks and earn cool badges along the way? Two different programs are available for Junior Rangers at Redwood National and State Parks. Both are fun, informative, and free!

Self-Guided Program

Visit any information center (see page 2) and pick up a free Junior Ranger Activity Booklet. Complete the activities at your own pace while exploring the parks

with your family. When you're done, return the completed booklet to any information center to get your badge

Redwood

UNIOR

Ranger-Guided Program

From games and crafts to hikes and watching wildlife explore some of the best places in California and

make new friends along the way. To get started, ask a ranger or visit an information center (see page 2) for the time and place of the next Junior Ranger activity. Get an official badge after completing the activities. There's even more prizes to be won, but you don't have to earn them all at Redwood: You can continue at over 70 other parks around the state!

Here at Redwood National and State Parks, we're proud of our Junior Rangers. They are true partners in helping preserve these special places.



Bringing the magic of the redwoods to classrooms, California State Parks' PORTS program uses video-conference technology to link students and park rangers. In existence since 2003, this

Parks as Classrooms Don't Get Left Inside!

AT REDWOOD NATIONAL AND STATE PARKS, LEARNING TAKES place at all levels! For over a quarter century, two outdoor schools in the parks have offered unique, hands-on, curriculum-based



distance-learning program reaches over 30,000 students per year.

Aligned with sixth grade California academic content standards, students get a behind-the-scenes look at Redwood National and State Parksfrom the latest canopy research to large-scale ecological restoration efforts now underway in the parks.

For more information visit PORTS online at www.ports.parks.ca.gov

Below: A California state park ranger chats live with students from the "EduGator."



education programming. National park education rangers guide students, parents, and teachers in resource-immersed field studies directly related to redwood ecosystems and the rich cultural histories of the area. All programs are aligned with National Science Standards and California Department of Education content standards for natural science, social science, and the arts.

HOWLAND HILL OUTDOOR SCHOOL

Situated above the Mill Creek watershed near the towering coast redwoods of Jedediah Smith Redwoods State Park, Howland Hill Outdoor School offers a variety of day-long and overnight experiences for students in preschool through sixth grade. Many students who took part in these programs in the early 1980s now return as teachers or parent chaperones, providing important generational connections to the outdoor school and the parks.

WOLF CREEK EDUCATION CENTER

Started in 1972 as a grassroots effort by local teachers eager to study the newly created Redwood National Park, today the Wolf Creek Education Center provides overnight programs (2¹/₂ days, including 2 nights lodging) for fourth through sixth grade students. Ideally located near Prairie Creek Redwoods State Park, in-depth study focuses on prairies, wetlands and streams, and the ancient coast redwood forest.



Top: Students learn about prescribed fire in a park meadow. Bottom: A ranger shows students how to read water quailty measurements.

Programs and facility use are by reservation only. Weekend and shoulder season rental of the facilities for redwood ecosystemsrelated study may also be available. For more information, please call 707-464-5101 or visit us online at www.nps.gov/redw/forteachers.



The well-maintained Jedediah Smith Campground offers exceptional opportunities to camp among old-growth coast redwoods

Developed Campgrounds

	Fee	Federal Senior/ Access Pass	Calif. Parks Disabled Pass	Calif. Parks Veterans Pass	# of Sites	Toilet	Shower	RV Max. Length	Trailer Max. Length	Water & Electric	Sewer	Dump Station	Yurt	Cabin
	\$		Ė		Δ	† ↑	2	₽	P	₹₽	N		Ē	鲁
Redwood Nation	al & State Pa	rks												
Jedediah Smith	\$35	\$17.50	\$17.50	Free	86	Flush	Yes	25 ft.	21 ft.	No	No	Yes	No	\$100/\$80
Mill Creek	\$35	\$17.50	\$17.50	Free	145	Flush	Yes	28 ft.	24 ft.	No	No	Yes	No	No
Elk Prairie	\$35	\$17.50	\$17.50	Free	75	Flush	Yes	27 ft.	24 ft.	No	No	No	No	\$100/\$80
Gold Bluffs Beach	\$35	\$17.50	\$17.50	Free	26	Flush	Yes	24 ft.	Prohibited	No	No	No	No	No
-// 🕮 🔰 Y	ESERVATIONS	reservatio	ons now ca	an be mac	de for ca	amping a	at Gold I	Bluffs Be	each and d during	Prairie	Creek ca	ampgrou	nds in	be
'n	ledwood Na nade at lea	ast 48 ho	ours in a	dvance b	y calli	ng 1-800)-444-7	275 or	online a	at www	Reser	veCalifo	ornia.co	om.
Nearby Public Cam	nping													
U.S. Forest Service														
Panther Flat	\$15	\$7.50	No	No	39	Flush	Yes	40 ft.	40 ft.	No	No	No	No	No
Grassy Flat	\$10	\$5	No	No	19	Pit	No	30 ft.	30 ft.	No	No	No	No	No
Patrick Creek	\$14	\$7	No	No	13	Flush	No	35 ft.	35 ft.	No	No	No	No	No
Big Flat	\$8	\$4	No	No	27	Pit	No	22 ft.	22 ft.	No	No	No	No	No
California State Parks														
Patrick's Point State Pa	n rk \$35	No	\$17.50	Free	124	Flush	Yes	31 ft.	31 ft.	No	No	Yes	No	\$80
Oregon State Parks														
Harris Beach	\$20/\$32	No	No	No	147	Flush	Yes	57 ft.	57 ft.	\$32	\$32	Yes	\$45	No
Alfred A. Loeb	\$24	No	No	No	48	Flush	Yes	66 ft.	66 ft.	\$24	No	No	No	\$45
Del Norte County														
Clifford Kamph	\$15	No	No	No	12	Flush	No	Tent Only	Tent Only	No	No	No	No	No
Florence Keller	\$15	No	No	No	28	Flush	No	32 ft.	32 ft.	No	No	No	No	No
Ruby Van Deventer	\$15	No	No	No	18	Flush	No	22 ft.	22 ft.	No	No	No	No	No
Humboldt County														
Big Lagoon	\$20/\$25	No	No	No	25	Flush	Yes	24 ft.	24 ft.	1 Elec.	No	No	No	No

A Backcountry Camps

For those who like to get away—a trail to themselves, a starlit sky at night, and a lullaby of crashing waves—Redwood National and State Parks offers

Designated Camp Ne

Camp Nearest Vehicle Access

Horses Bikes Water

you more than 200 miles (322 km) of extraordinary backcountry trails and seven designated backcountry camps. Whether on foot, bicycle or horseback (see page 11 for more info.), you'll traverse a wide variety of natural habitats including redwood forests, prairies, rivers and woodlands.

Backcountry camping in Redwood National and State Parks *is allowed only in designated backcountry sites* and at dispersed locations on Redwood Creek gravel bars (see below). Except at Redwood Creek gravel bars, all camps feature picnic tables and food storage lockers. Toilets are located at all designated backcountry sites except at 44 Camp.

Backcountry Use Permits

Backcountry permits are *required* for all backcountry camping. In summer 2020 we began issuing these permits online only. Visit www.nps.gov/redw to apply for a backcountry camping permit.

CAUTION: CROSSING REDWOOD CREEK

Redwood Creek may be dangerous and/or inaccessible during t¹ rainy season and/or high flow stages. Always check with a pc ranger or inquire at any information center (see page 2) for th latest conditions. Two bridges over the creek (via the Redwood Creek Trail) are only in place during the summer, usually June-September.

North of Klamath River										
Little Bald Hills (5 sites)	Little Bald Hills Trailhead: <i>3 mi. to camp</i>	\checkmark	\checkmark	Pack in or bring filter/purifier	Trough, corral, & non- potable water spigot					
DeMartin (10 sites)	Wilson Creek Picnic Area: 2.5 mi. to camp		✓ *	Pack in; no reliable source nearby	* Limited bike access; ask a ranger for more info.					
South of Klamath Ri	ver									
Flint Ridge (8 sites)	Coastal Trail - Flint Ridge Section Trailhead: ¼ mi. to camp		√ *	Pack in; no reliable source nearby	* No riding on trails; must walk bike ¼ mi. to camp from trailhead/Coastal Dr.					
Gold Bluffs Beach (1 site in developed campground)	Prairie Creek Visitor Center: ~4½ mi. to camp (longer via bike route)		\checkmark	Potable water; normally available	Hlker/biker ONLY. Max. of 8 people. \$5 per person/night. (Between sites 19 and 20.)					
Elam Creek (3 sites)	Redwood Creek Trailhead (hikers only): 3 mi. to camp	\checkmark		Pack in or filter/purify from Redwood Creek tributaries	Horse access via Orick Horse Trailhead (fees apply): ~6 mi.					
44 Camp (4 sites)	Tall Trees Trailhead: ~3 mi. to camp			Pack in or filter/purify from Redwood Creek tributaries	Backpackers only. No toilets.					
Redwood Creek (dispersed; no facilities)	Tall Trees Trailhead: ~2 mi. to gravel bars			Pack in or filter/purify from Redwood Creek tributaries	Camp only on gravel bars upstream of MacArthur Creek & no closer than ¼-mile from Tall Trees Grove.					



Hundreds of miles of trails beckon hikers, bikers, and horseback riders in Redwood National and State Parks.

Choose Your Own Adventure!

More than 200 miles of trails traverse a mosaic of habitats at Redwood National and State Parks. Whatever your interest, experience, or fitness level, there's a trail adventure for you! This visitor guide does not ensure a safe trail experience. Inquire at any visitor center (see page 2) for trip-planning advice and trail conditions.You can get maps or guidebooks from any cooperating association bookstore.



Simpson-Reed Grove, Big Tree Wayside, Elk Prairie, Foothills/ Prairie Creek Loop, Leiffer Loop and Revelation trails will lead you through oldgrowth redwood groves (see page 6-7).



Suggested hikes in the chart below are just a sample of possible adventures and may not be suitable for everyone. Circled numbers next to each trail/route name reference trailhead locations indicated on the map on pages 6-7. Mid-level walks/hikes are shown in red; longer day hikes in blue. Short on time? Check-out "Recommended Short Walks" (1-5) on page 6.

Suggested Hikes



Bicycles are permitted on all public roadways open to vehicle traffic, as well as on designated backcountry bicycle routes:

Little Bald Hills Trail Camp: Little Bald Hills Camp

Coastal Trail Last Chance & Gold Bluffs Beach sections Camp: Gold Bluffs Beach Campground

Ossagon Trail

Davison Trail

Streelow Creek Trail

Lost Man Creek Trail

Biker/hiker campsites are available at developed campgrounds and at two designated backcountry camps (see page 10). For more information, including a free Bicycle Routes brochure, contact any visitor center or visit us online at www.nps.gov/redw/planyourvisit/bikes



Horses and pack animals are welcome on three designated trails, with opportunities for short day rides or multi-day trips. Camping is allowed at two stock-ready sites along these trails (see "Backcountry Camping" on page 10):

Little Bald Hills Trail Camp: Little Bald Hills Camp

Mill Creek Horse Trail Day-use only.

Orick Horse Trail Camp: Elam Creek Camp

Horses are also allowed on Crescent, Hidden, and Freshwater beaches, and within the Redwood Creek streambed up to the first footbridge/trail crossing of Redwood Creek.

Animals may not graze park vegetation, and must be hobbled or tied to a hitching post when unattended. Carry only pellets or weed-free feed.

Contact us for more info. (see page 2) or visit **www.nps.gov/redw/planyourvisit/horses**.



Ask at a visitor center how your dog can become a **BARK! RANGER.**

Walker Road and Cal Barrel Road are great places to walk through old-growth redwoods with your pets (see page 6-7).

Unless posted—with the exception of service animals—pets are *not* allowed on park trails, at ranger-led programs, or in park buildings.

For safety, pets *on a leash not exceeding six feet in length* are allowed only at designated campgrounds, picnic areas, public roads, parking areas, and beaches with road access.

While pets are family, wild park trails are not the best place for them. Well-behaved pets can become stressed by unfamiliar surroundings and threaten visitors or wildlife. Predators may see pets as prey, placing pet and owner in danger.

Thank you for your cooperation!



TRAILHEAD SECURITY! Whenever leaving your vehicle, secure all valuables and keep them out of sight. Better yet, take them with you!

Trail/Route Name(s) Trailhead(s)		Distance/Duration (Approx.)	Difficulty	Additional Info.	
Mid-Level Walks/Hikes					
6 Cadra Loop Trail	~1⁄2 mile north of Crescent City on Northcrest Dr. then 1 1⁄2 miles NW on Old Mill Road.	4¼ mile loop / 2 hours 3 hours round-trip	Easy: moderately level.	Lake Early Wildlife Area Info. Center: Lagoon and wetlands, coastal dunes, conifer forest, meadows, birdwatching.	
7 Brown Creek	1¾ miles north of Elk Prairie on east side of Newton B. Drury Scenic Parkway	2 mile there and back / 1 hour	Easy: moderately level.	Old-growth redwoods. Brown Creek Trail leads to some notable historical markers.	
8 Prairie Creek / Foothills	Prairie Creek Visitor Center: 1 mile north of US 101 on the Newton B. Drury Scenic Parkway	2½ mile loop / 1 hour	Easy (overall): Relatively level.	Loop: Prairie Creek Trail north, east across parkway to Foothill Trail, Foothill Trail south, west across parkway to Prairie Creek Visitor Center.	
9 Trillium Falls	Elk Meadow Day Use Area: 3 miles north of Orick, Calif. off US 101.	2¾ mile loop / 1½ hours	Moderate: Some non-steep grades.	Old-growth redwoods, Trillium Falls, Roosevelt elk.	
Longer Day Hikes					

0 Little Bald Hills Trail	Signed trailhead on east end of Howland Hill Road (see page 7), ~¾ mile east of Stout Grove.	9½ miles (to park boundary and back) / 5-6 hours	Moderate to strenuous: 1800-foot ascent/descent (out and back) over 4¾ miles to/from park boundary.	Old-growth redwoods, mixed conifer forest, pine-studded prairie. Watch for bikes & horses on trail.
1 Boy Scout Tree	From Crescent City, Calif.: 3½ miles east of Elk Valley Road on Howland Hill Road (unpaved through park).	5½ miles (out and back) / 4 hours round-trip	Moderate: Some steep grades with switchbacks.	Old-growth redwoods, riparian corridor, Fern Falls, Boy Scout Tree (optional).
Coastal Trail - Last Chance Section Crescent Beach Overlook to Damnation Creek Trail	Crescent Beach Overlook: Southern end of Enderts Beach Road (just south of Crescent City, Calif.).	13 miles (out and back) / 6-9 hours round-trip	Strenuous: Steep 1000-foot descent/ ascent (out and back) over 1-mile section south of Nickel Creek.	Ocean views, Enderts Beach, Damnation Creek, old-growth redwoods. CHECK with park rangers to see if it is open.
B Fern Canyon / Friendship Ridge / West Ridge / Coastal Trail	Fern Canyon Trailhead and parking area at end of Davison Road	7 mile loop / 4 hours	Moderate (overall): Steep grades and switchbacks on Friendship Ridge Trail.	Loop: Fern Canyon Trail east, Friendship Ridge Trail north, West Ridge Trail northwest, Coastal Trail south.
James Irvine / Clintonia / Miners Ridge	Prairie Creek Visitor Center: 1 mile north of US 101 on the Newton B. Drury Scenic Parkway	6½ mile loop / 3-4 hours	Moderate (overall): Some steep grades on Clintonia and Miners Ridge trails	James Irvine Trail northwest, Clintonia Trail south, Miners Ridge Trail southeast.
James Irvine / Fern Canyon / Davison Road / Miners Ridge	Prairie Creek Visitor Center: 1 mile north of US 101 on the Newton B. Drury Scenic Parkway	12 mile loop / 6 hours	Moderate (overall): Some steep grades on Miners Ridge Trail.	James Irvine Trail northwest then southwest into Fern Canyon, Davison Road south, Miners Ridge Trail southeast.
Tall Trees Trailhead accessible via free online permit: www.nps.gov/redw	6½ miles southeast of US 101 on Bald Hills Road, then 6½ miles south on unpaved Tall Trees Access Road.	3½ mile semi-loop / 4 hours (<i>includes</i> drive to/from trailhead)	Moderately strenuous: 800-foot descent/ascent (out and back) over 1¼ miles to/from Tall Trees Grove.	Old-growth redwoods, Redwood Creek access, Tall Trees Grove.

Protect Yourself...

Beach Safety

Before hitting the beach, check for storm or high surf advisories and be aware of changing tide levels—tide charts are available at all visitor centers (see page 2). Never turn your back on the surf: large "rogue" or "sneaker" waves may strike unexpectedly. Supervise children at all times.

Tsunamis

Most commonly caused by earthquakes, tsunamis are series of large waves or surges that may strike the coast for eight hours or longer. If you feel an earthquake, see the ocean suddenly recede, or receive any other tsunami warning: immediately move inland or to higher ground; stay away from coastal areas until officials permit you to return.

Poison Oak

Leaves of three, let them be! Poison oak occurs in various forms in the parks—it can be vine-like or a free-standing shrub. Stay on trails and look for the three distinctive, smooth, shiny leaflets that are bright green or red in new shoots or during the dry season. Contact with leaves can cause an itchy skin rash—wash thoroughly if you brush against poison oak.

Ticks

Ticks carrying Lyme disease occur in the area. Stay on trails and check clothing frequently (light-colored clothes enhances visibility). Tuck pant legs into socks shirts into pants. Inspect your body thoroughly after hiking.

High Winds

Avoid old-growth forests in high wind. Entire trees or heavy branches ("widow-makers") can fall from hundreds of feet above at high speeds.

Mountain Lions

Mountain lions, or cougars, are seldom seen in these parks. Like any wild animal, they can be dangerous. To prevent an encounter: hike in groups (not alone) and keep children close—don't let them run ahead on the trail;

keep a clean camp; always be alert to your surroundings. If you meet a mountain lion: do **NOT** run, crouch down, or bend over—stand and face the animal; pick-up children and appear large; remain calm and back away slowly, giving the animal a chance to leave the area; if the animal approaches, yell loudly, wave arms, and throw objects; if attacked, fight back!

... Protect Your Parks

Tidepools

While exploring, protect yourself and the fragile creatures that live here: step carefully among slick rocks; return all rocks and tidepool life to their original position and orientation; be aware of changing tides.

Aquatic Hitchhikers

Help prevent the spread of invasive species such as New Zealand mudsnail, quagga mussel, and Asian clam. Never release plants, fish, or other animals into a body of water unless they came from that body of water. When leaving water: remove any visible mud, plants, fish, or other animals from recreational equipment and drain water before transporting; clean and dry any equipment or clothing that comes into contact with water.

Invasive Plants and Diseases

Sudden Oak Death is a disease killing millions of oak and tanoak trees in Calif. and Ore. A root-rotting fungus is killing Port-Orford-cedar throughout its limited range. Non-native invasive plants such as Scotch broom, English ivy, and yellow starthistle compete with native plants and alter ecosystems. You can help: stay on established trails; clean mud and debris from shoes, pets, livestock, and tires before exploring your parks.

Marine Mammals

Marine mammals are protected by the Marine Mammal Protection Act. Stay at least 75 feet away—like all park animals, they're wild, unpredictable, and potentially dangerous. Never approach seal pups on the beach they're resting and waiting for their mothers to bring food.

Never Feed Wildlife

Feeding wildlife is dangerous to you, other humans, and the fed animal. It's against the law, too! A fed bear that becomes habituated to humans often has to be killed; feeding ravens and jays may result in increased populations of these predatory birds, threatening endangered species like marbled murrelets and snowy plovers.

Please keep a clean camp or picnic site and store all food or smelly items out of sight in a locked car or bear-proof locker. When cooking or preparing food, keep all food within arm's reach.



As a participant in both the National Park Service Climate Friendly Parks and California State Parks Cool Parks programs, Redwood National and State Parks belongs to an enterprising network of parks putting climatefriendly behavior at the forefront of sustainability planning. By conducting an emission inventory, setting emission reduction goals, developing an Action Plan, and committing to educate staff, visitors, and the community about climate change, Redwood is taking a leading role in climate change response.

Here's just some of the more visible climatefriendly actions Redwood has already taken to help preserve our natural and cultural treasures for future generations:



In collaboration with Humboldt State University's Schatz Energy Research Center, existing facilities are being retrofitted with energy efficient technologies that reduce or eliminate energy consumption.



Fleet sizes have been reduced and many conventional vehicles have been replaced with energy efficient and electric models.



Recycling for a variety of materials is available throughout the parks—look for receptacles at day use areas, information centers, and campgrounds.

To view Redwood's Action Plan or learn more about Climate Friendly Parks, visit www.nps.gov/climatefriendlyparks.

For more information on Cool Parks, visit www.parks.ca.gov/?page_id=24872.



Redwood Parks Conservancy

Redwood Parks Conservancy (RPC) is a non-profit cooperating association established to foster understanding, enjoyment, and stewardship of our parks and public lands through educational outreach, visitor services, and support of our partners entrusted with the care of public lands along California's North Coast. Proceeds from visitor center and online store sales, as well as fundraising events,

are returned to these special places to provide interpretive and educational programs and materials. This *Visitor Guide*, too, was made possible by a generous donation from Redwood Parks Conservancy.

REDWOOD PARKS

CONSERVANCY

Visit our social media channels:

VIPs: Volunteers in Parks

Volunteers play an ever-increasing role in our parklands. At Redwood, VIPs work side-by-side with National Park Service, California State Park and Redwood Park Conservancy employees to help care for these special places. Whether staffing a visitor center front desk, serving as a campground host, assisting park scientists in the field or lab, or picking up litter, volunteers are true stewards of our natural and cultural heritage!

We welcome VIPs from all over the United States and the world to live and work in this special place (housing may be available).

To learn about available VIP opportunities and to apply online, visit www.volunteer.gov





Redwood National and State Parks 1111 Second Street Crescent City, CA 95531 (707) 465-7335

www.nps.gov/redw

favorite social media outlets:



Facebook: /redwoodparks Instagram: @redwoodparks

To become a RPC member and/or make an online donation to support your public lands, visit: www.redwoodparksconservancy.org For opportunities as a campground host, visit www.parks.ca.gov/? page_id=886

> Removing invasive plants at Elk Meadow



